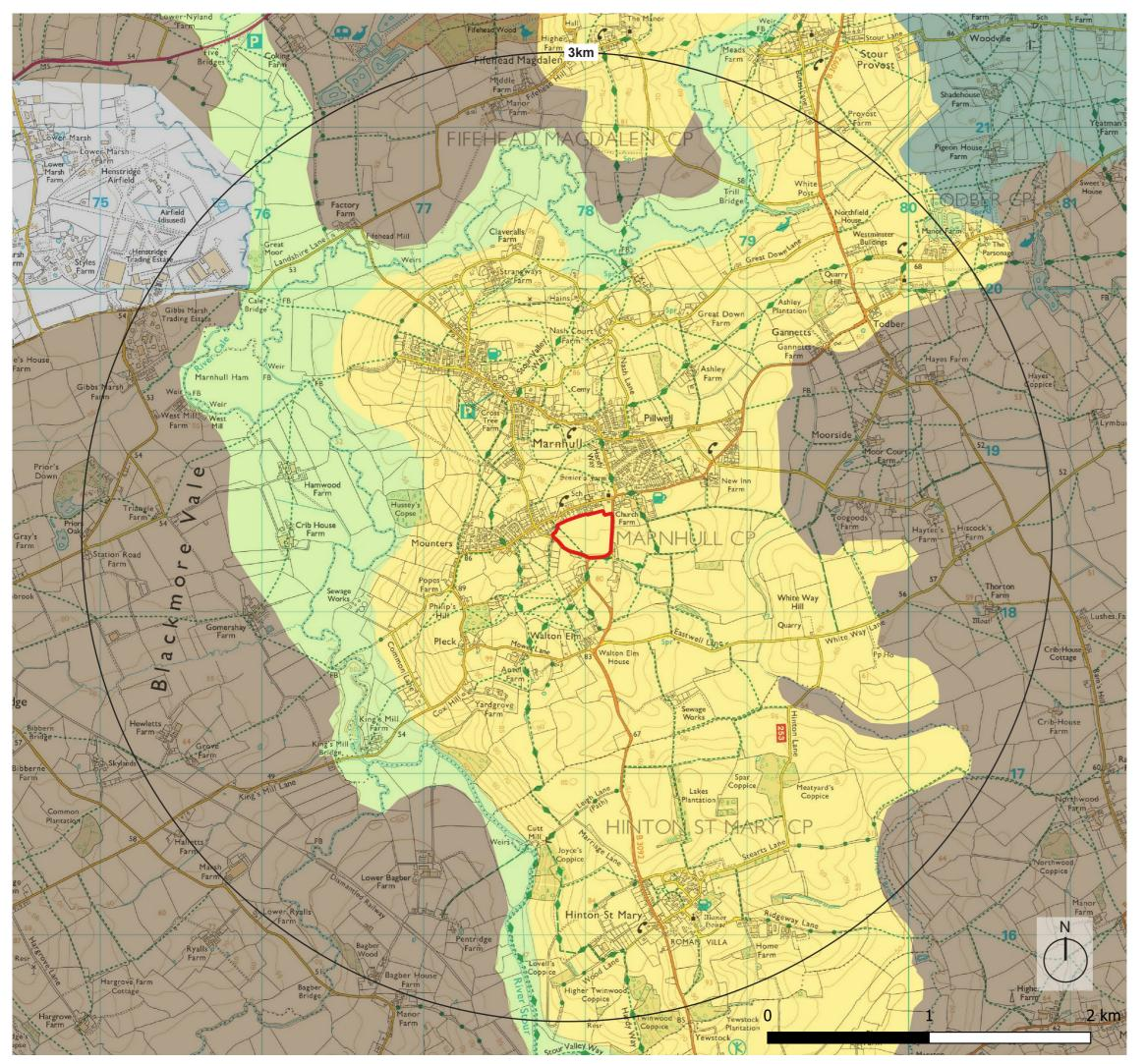


Key

Site boundary

Figure 1





Key

Site boundary

Dorset Council Landscape Character Areas

Blackmore Vale

North Dorset Limestone Ridges

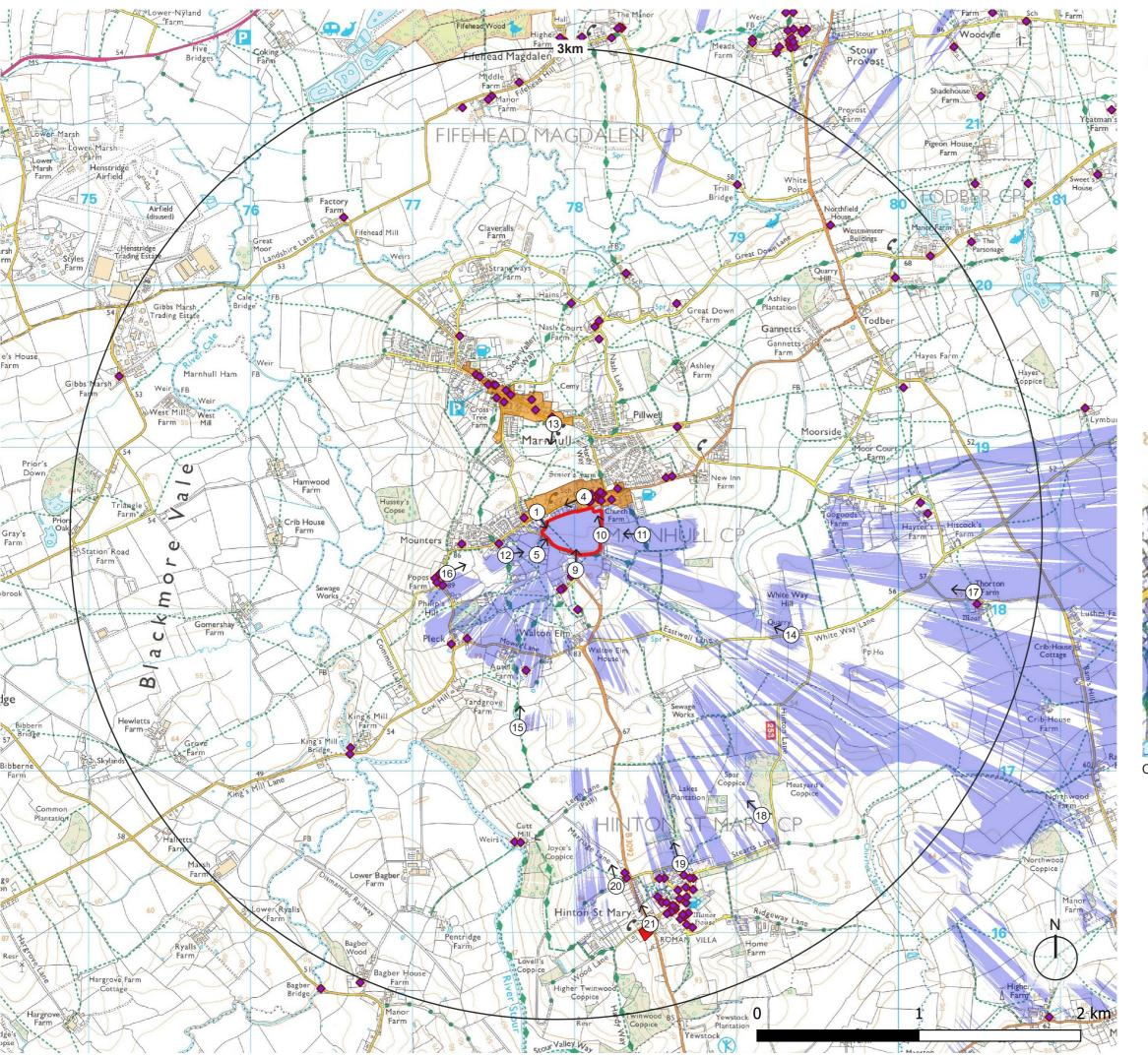
Outside Dorset

North Blackmore Rolling Vales

Upper Stour Valley

Figure 2



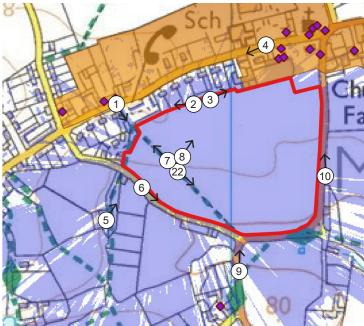


Key

Site boundary

Zone of Theoretical Visibility (ZTV)

- Theoretically Visible
- Listed Building
- Conservation Area
- Scheduled Monument
- ←1) Photographic viewpoint



Close up of site area

Figure 3

